

3 副

METHANE EMISSIONS DETECTION, GEO LOCATION AND QUANTIFICATION





John Crane is an active participant in the effort to reduce methane emissions

# Engagement with Key Stakeholders



# What is Driving Energy Companies to Act?



Carbon footprint reduction and Environmental impact (Paris Agreement)



Transform emissions into profitability; more energy availability for the market



Safety



Government regulations



Pressure from Investors



Pressure from Activists

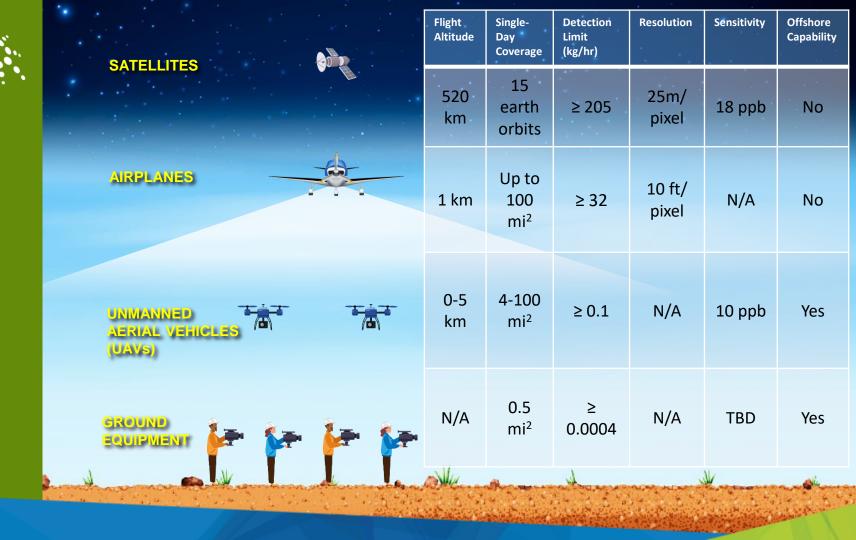






**Methane Detection** 

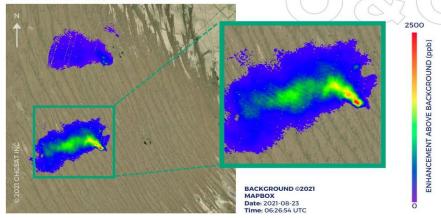
John crane




# **Satellite Methane Detection**


#### Satellite CH<sub>4</sub> Measurement


Oil & Gas - Turkmenistan, Central Asia



- Largest aerial coverage option
- Results provided in ppb methane
- Identify super-emitters for further investigation
- Not dependent on local licenses, permits, or regional stability









 Time: June 9, 2019
 Leak size:

 10:42:15 CST
 108 kg/hr

Lat: Number.One° Long: Number.Two °

Wind speed: 14 kph, 305 deg

17-11

ohn er

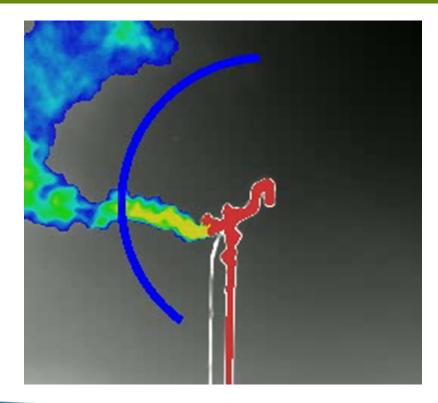
Site: Example Asset No.: 12345 Owner: ABC Energy

### **UAV Methane Detection & Quantification**



- Visual Line of Sight (VLOS) options and BVLOS (Beyond Visual Line of Sight) options
- Onshore and offshore applications
- Quantifiable, actionable reporting with repeatable workflows
- Future state: meet or exceed regulatory reporting requirements

# **On-Ground Confirmation**





- Trained operators pinpoint and quantify leaks identified by satellite or airplane
- Meet or exceed regulatory reporting requirements
- Quantifiable, actionable reporting



# **Way Forward**



- Best-in-class methane detection and quantification technologies
- Global footprint
- Data for each plume gets loaded into your spatial data and repair management systems
- John Crane work with your teams to create and implement repair, mitigation, and monitoring plans
- Partnering with customers to achieve energy transition goals





### **Questions and Answers**

